

## NOTICE OF OPERATING PLAN FORECAST - **BURNTWOOD RIVER FLOW**

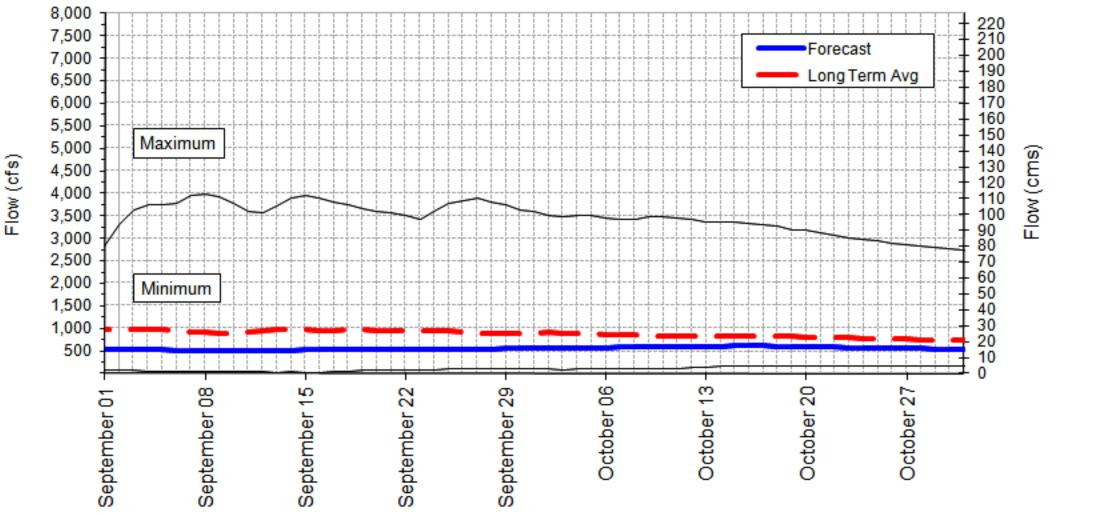
On September 1, 2012 the Burntwood River flow is forecasted to be 550 cubic feet per second (cfs). The flow is expected to remain fairly constant near 500 cfs until the end of September.

During the month of October the flow is expected to gradually increase to 610 cfs by the end of the second week and then decrease to 540 cfs by the end of October

Distribution List: CHIEF, Tataskweyak Cree Nation, Split Lake

### BURNTWOOD RIVER INFLOWS

60-Day Water Level Forecast Sep 01, 2012 to Oct 31, 2012



Manitoba Hydro Hydraulic Operations Department

Aug 30, 2012

▲ Manitoba Hydro

Notes:

- Based on EOP Forecast dated: Aug 30, 2012
- Period of Record: Apr/77 to Present
- Conversion: 1 cms = 35.31 cfs



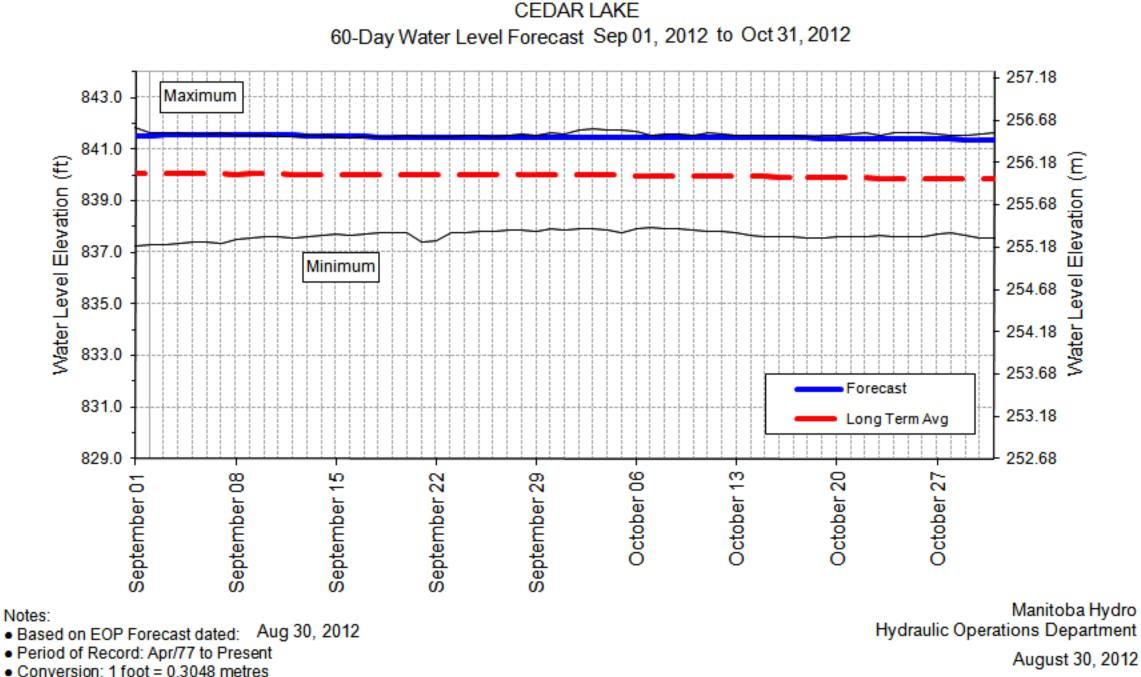
## NOTICE OF OPERATING PLAN FORECAST - **CEDAR LAKE**

On September 1, 2012 the level of Cedar Lake is forecasted to be 841.5 feet. The level of the lake is expected to remain fairly constant until the second week of the month and then fall 2 inches to elevation 841.4 feet by the third week of the month and then remain fairly constant near elevation 841.4 feet until the end of September.

During the month of October the level of the lake is expected to remain fairly constant near elevation 841.4 feet.

This information is also available from the Manitoba Hydro website at www.hydro.mb.ca.

Distribution List: CHIEF, Chemawawin Cree Nation, Easterville CHIEF, Grand Rapids First Nation MAYOR, Easterville Community Council MAYOR, Town of Grand Rapids Opaskwayak Commercial Fishermens Coop, R. Lavallee, The Pas RCMP, Chemawawin Detachment, Easterville Tolko Industries Ltd., T. Romanchuk, The Pas CBC North Country Radio for broadcast in Cree & English @ 8:30 AM & 12:30 PM for 4 consecutive days from receipt



Please post this graph in a conspicuous location for residents' reference.





## NOTICE OF OPERATING PLAN FORECAST - **CROSS LAKE**

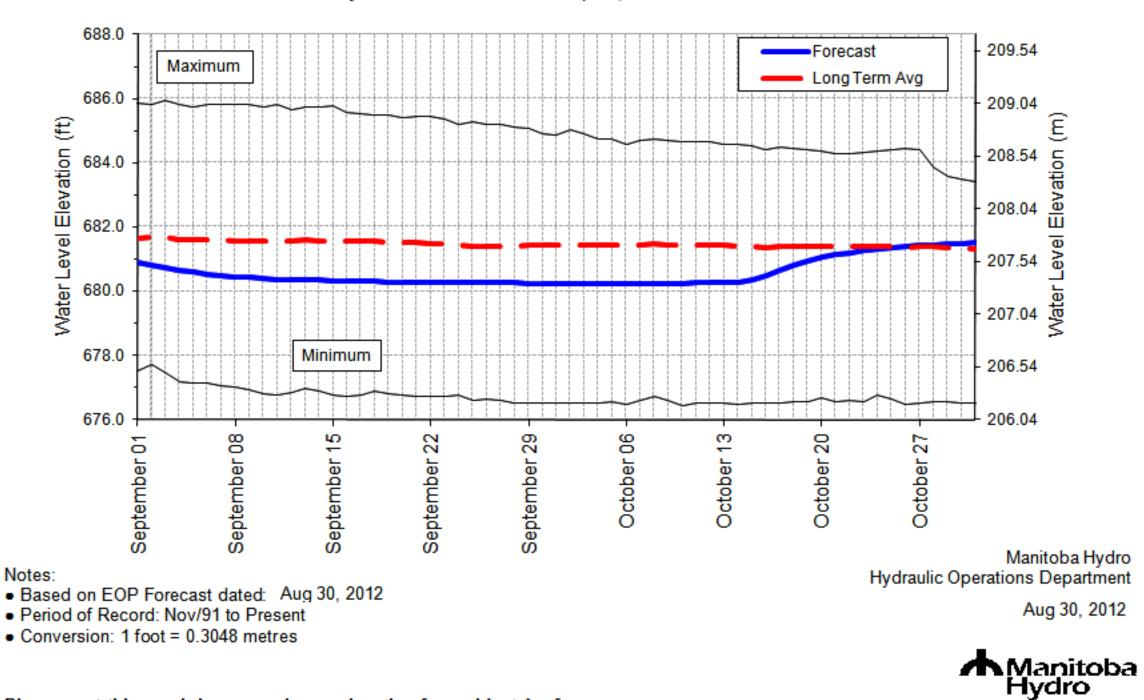
On September 1, 2012 the level of Cross Lake is forecasted to be 680.9 feet. The level of the lake is expected to fall 8 inches to elevation 680.3 feet by the fourth week of the month and then remain fairly constant near elevation 680.2 feet until the end of September.

During the month of October the level of the lake is expected to remain fairly constant until the second week of the month and then rise 1 foot 3 inches to elevation 681.5 feet by the end of the month.

This information is also available from the Manitoba Hydro website at www.hydro.mb.ca.

Distribution List: CHIEF, Cross Lake First Nation MAYOR, Cross Lake Community Council Cross Lake First Nation, Key Communicator, M. Scott, Cross Lake MB Conservation, Cross Lake MB Conservation, Regional Wildlife Mgr, D. Hedman, Thompson MB Water Stewardship, Environmental Assess & Review, B. Blunt, Winnipeg CBC North Country Radio for broadcast as Community Service Announcement Arctic Radio CHTM Thompson for broadcast in Cree & English @ 7:00 PM & 8:30 PM for 4 consecutive days from receipt

CROSS LAKE 60-Day Water Level Forecast Sep 01, 2012 to Oct 31, 2012



Please post this graph in a conspicuous location for residents' reference.



## NOTICE OF OPERATING PLAN FORECAST - **FOOTPRINT LAKE**

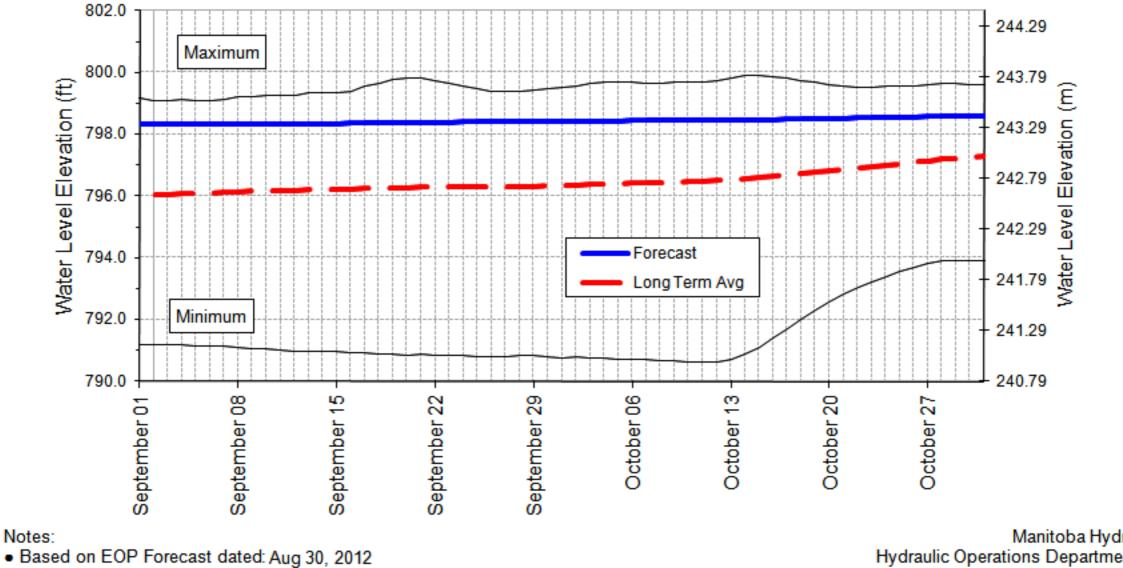
On September 1, 2012 the level of Footprint Lake is forecasted to be 798.4 feet. The level of the lake is expected to remain fairly constant near elevation 798.4 feet during the month of September.

During the month of October the level of the lake is expected to remain fairly constant until the third week of the month and then rise 2 inches to elevation 798.6 feet by the end of the month.

This information is also available from the Manitoba Hydro website at www.hydro.mb.ca.

Distribution List: CHIEF, Nisichawayasihk Cree Nation, Nelson House MAYOR, Nelson House Community Council MB Conservation, Regional Wildlife Mgr, D. Hedman, Thompson MB Water Stewardship, Environmental Assess & Review, B. Blunt, Winnipeg CBC North Country Radio for broadcast as Community Service Announcement Arctic Radio CHTM Thompson for broadcast in Cree & English @ 7:00 PM & 8:30 PM for 4 consecutive days from receipt NCN Achimowin TV/Radio Communications for broadcast in Cree & English for 4 consecutive days from receipt

FOOTPRINT LAKE 60-Day Water Level Forecast Sep 01, 2012 to Oct 31, 2012



Period of Record: Apr/77 to Present

Conversion: 1 foot = 0.3048 metres

Manitoba Hydro Hydraulic Operations Department Aug 30, 2012



Please post this graph in a conspicuous location for residents' reference.



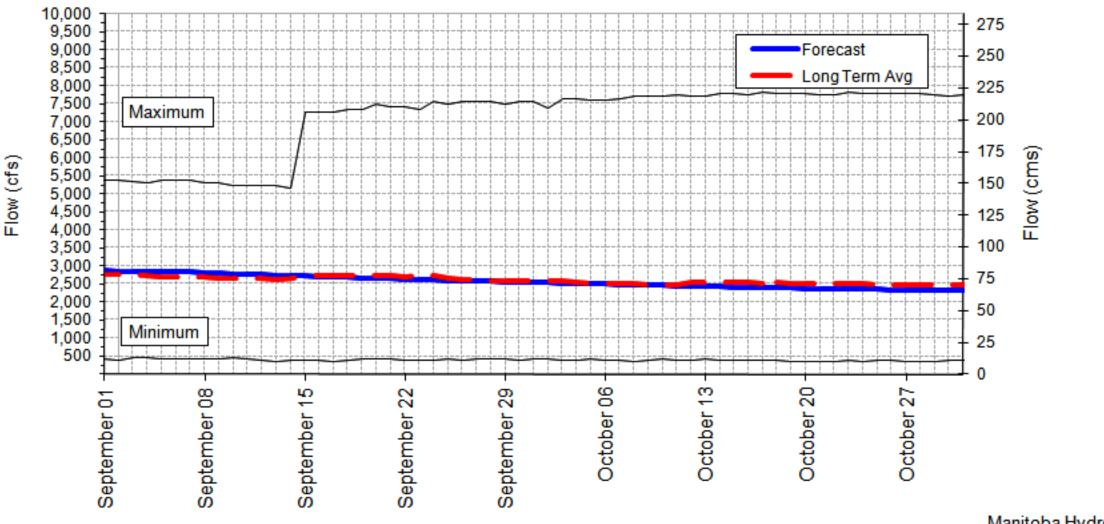
## NOTICE OF OPERATING PLAN FORECAST - **GRASS RIVER FLOW**

On September 1, 2012 the Grass River flow is forecasted to be 2,900 cubic feet per second (cfs). The flow is expected to gradually decrease to 2,600 cfs by the end of September.

During the month of October the flow is expected to gradually decrease to 2,300 cfs by the end of the month.

Distribution List: CHIEF, Tataskweyak Cree Nation, Split Lake

### GRASS RIVER INFLOWS 60-Day Water Level Forecast Sep 01, 2012 to Oct 31, 2012



Manitoba Hydro Hydraulic Operations Department

Aug 30, 2012

A Manitoba Hydro

Notes:

- Based on EOP Forecast dated: Aug 30, 2012
- Period of Record: Apr/77 to Present
- Conversion: 1 cms = 35.31 cfs



## NOTICE OF OPERATING PLAN FORECAST - **GUNISAO RIVER FLOW**

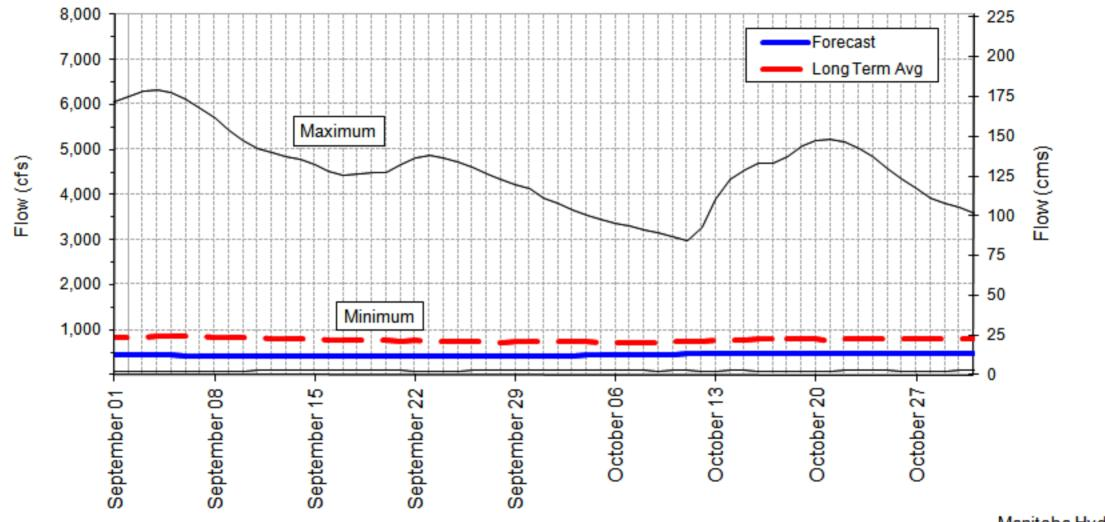
On September 1, 2012 the Gunisao River flow is forecasted to be 450 cubic feet per second (cfs). The flow is expected to gradually decrease to 400 cfs by the end of September.

During the month of October the flow is expected to gradually increase to 470 cfs by the end of the second week of the month and then remain fairly constant near 470 cfs until the end of October.

Distribution List: CHIEF, Tataskweyak Cree Nation, Split Lake

### GUNISAO RIVER INFLOWS

60-Day Water Level Forecast Sep 01, 2012 to Oct 31, 2012



Manitoba Hydro Hydraulic Operations Department

Aug 30, 2012

▲ Manitoba Hydro

Notes:

- Based on EOP Forecast dated: Aug 30, 2012
- Period of Record: Apr/77 to Present
- Conversion: 1 cms = 35.31 cfs



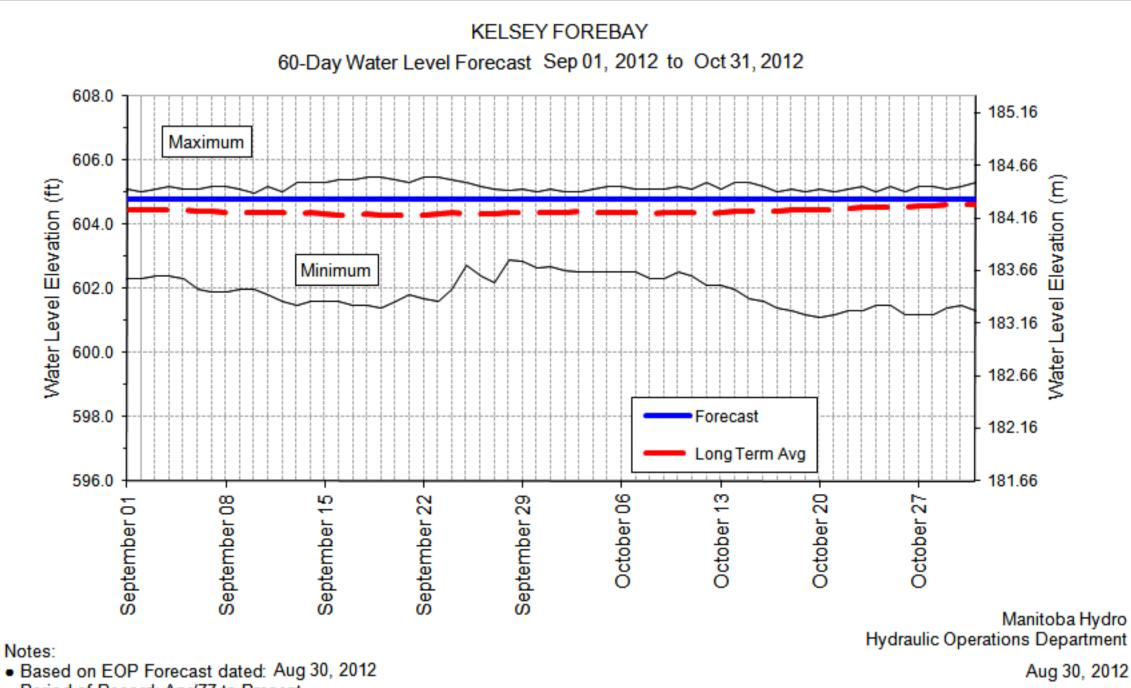
### NOTICE OF OPERATING PLAN FORECAST - **KELSEY FOREBAY**

On September 1, 2012 the level of Kelsey Forebay on the Nelson River is forecasted to be 604.8 feet. The level of the lake is expected to remain fairly constant near elevation 604.8 feet during the month of September.

During the month of October the level of the lake is expected to remain fairly constant near elevation 604.8 feet.

This information is also available from the Manitoba Hydro website at www.hydro.mb.ca.

#### Distribution List: CHIEF, Tataskweyak Cree Nation, Split Lake CHIEF, Cross Lake First Nation MAYOR, Cross Lake Community Council MAYOR, Pikwitonei Community Council MAYOR, Thicket Portage Community Council MB Conservation, Regional Wildlife Mgr, D. Hedman, Thompson Split Lake Trappers Assoc, E. Flett, Split Lake Tataskweyak Trust, Key Communicator, J. Garson, Split Lake Tataskweyak Trust, Mgr, M. Garson, Split Lake CBC North Country Radio for broadcast as Community Service Announcement Arctic Radio CHTM Thompson for broadcast in Cree & English @ 7:00 PM & 8:30 PM for 4 consecutive days from receipt CJKD Split Lake Radio for broadcast in Cree & English twice daily for 4 consecutive days from receipt



- Period of Record: Apr/77 to Present
- Conversion: 1 foot = 0.3048 metres

Please post this graph in a conspicuous location for residents' reference.

▲ Manitoba Hydro



## NOTICE OF OPERATING PLAN FORECAST - **KELSEY OUTFLOWS**

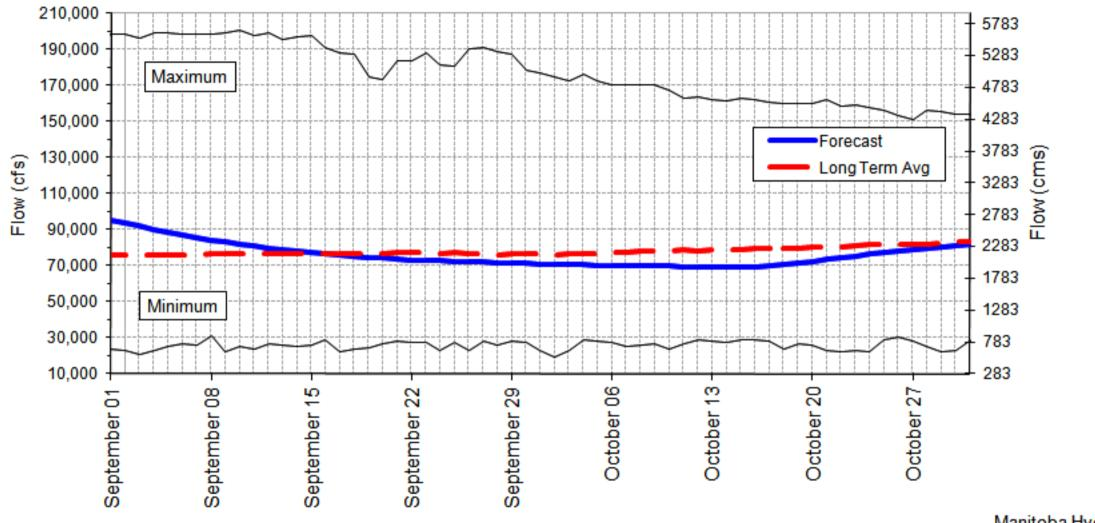
On September 1, 2012 the outflow from Kelsey G.S. is forecasted to be 95,000 cubic feet per second (cfs). The outflow is expected to gradually decrease to 71,200 cfs by the end of September.

During the month of October the outflow is expected to gradually decrease to 69,200 cfs by the third week of the month and then gradually increase to 81,600 cfs by the end of the month.

Distribution List: CHIEF, Tataskweyak Cree Nation, Split Lake

### KELSEY OUTFLOWS

60-Day Water Level Forecast Sep 01, 2012 to Oct 31, 2012



Notes:

Based on EOP Forecast dated: Aug 30, 2012

Period of Record: Apr/77 to Present

Conversion: 1 cms = 35.31 cfs

Manitoba Hydro Hydraulic Operations Department

Aug 30, 2012

▲ Manitoba Hydro



## NOTICE OF OPERATING PLAN FORECAST - **KETTLE OUTFLOWS**

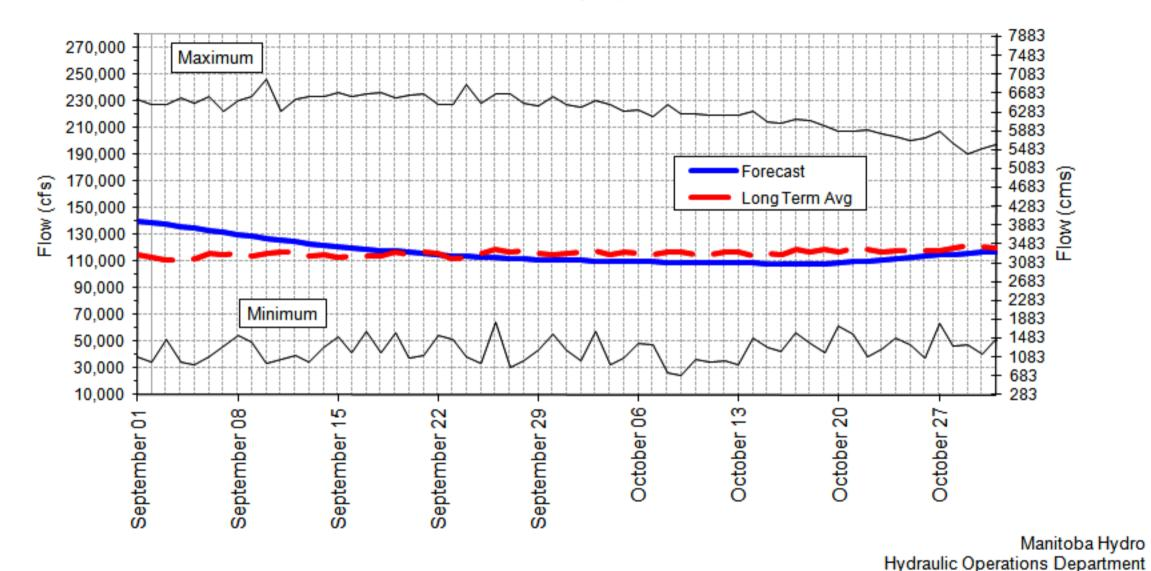
On September 1, 2012 the outflow from Kettle G.S. is forecasted to be 140,200 cubic feet per second (cfs). The outflow is expected to gradually decrease to 111,100 cfs by the end of September.

During the month of October the outflow is expected to gradually decrease to 108,100 cfs by the third week of the month and then gradually increase to 117,500 cfs by the end of the month.

Distribution List: CHIEF, Tataskweyak Cree Nation, Split Lake

### KETTLE OUTFLOWS

60-Day Water Level Forecast Sep 01, 2012 to Oct 31, 2012



Notes:

- Based on EOP Forecast dated: Aug 30, 2012
- Period of Record: Apr/77 to Present
- Conversion: 1 cms = 35.31 cfs



Aug 30, 2012



## NOTICE OF OPERATING PLAN FORECAST - LAKE WINNIPEG OUTFLOWS

On September 1, 2012 the outflow from Lake Winnipeg is forecasted to be 73,040 cubic feet per second (cfs). The outflow from the lake is expected to remain fairly constant near 73,000 cfs until the end of September.

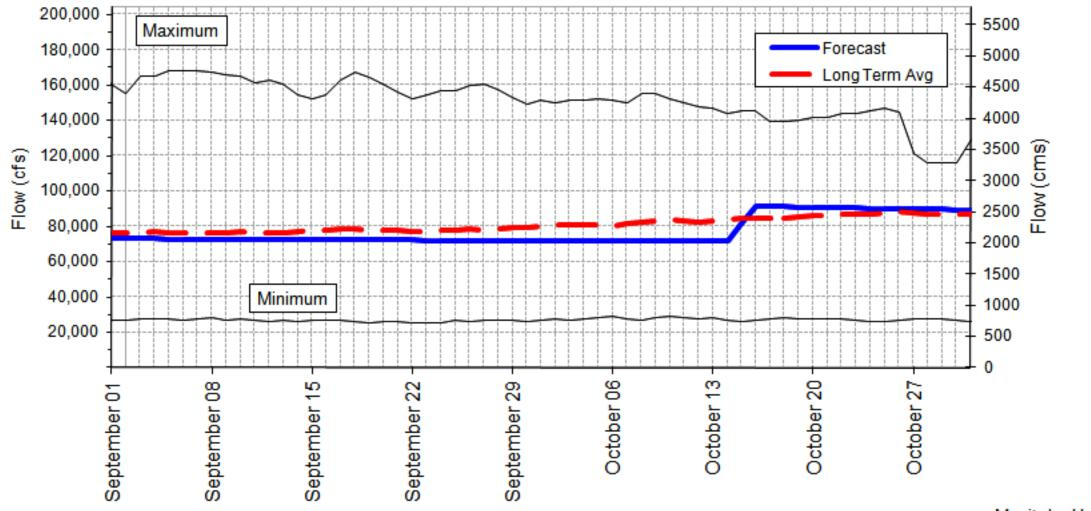
During the month of October the outflow is expected to be increased on October 15 to 81,400 cfs and increased on October 16 to 91,300 cfs. The outflow is then excepted to gradaully decrease to 89,400 cfs by the end of the month.

This information is also available from the Manitoba Hydro website at www.hydro.mb.ca.

**Distribution List:** CHIEF, Norway House Cree Nation MAYOR, Norway House Community Council CHIEF, Tataskweyak Cree Nation, Split Lake

### LAKE WINNIPEG OUTFLOWS

60-Day Water Level Forecast Sep 01, 2012 to Oct 31, 2012



Manitoba Hydro Hydraulic Operations Department

Aug 30, 2012



Notes:

- Based on EOP Forecast dated: Aug 30, 2012
- Period of Record: Apr/77 to Present
- Conversion: 1 cms = 35.31 cfs

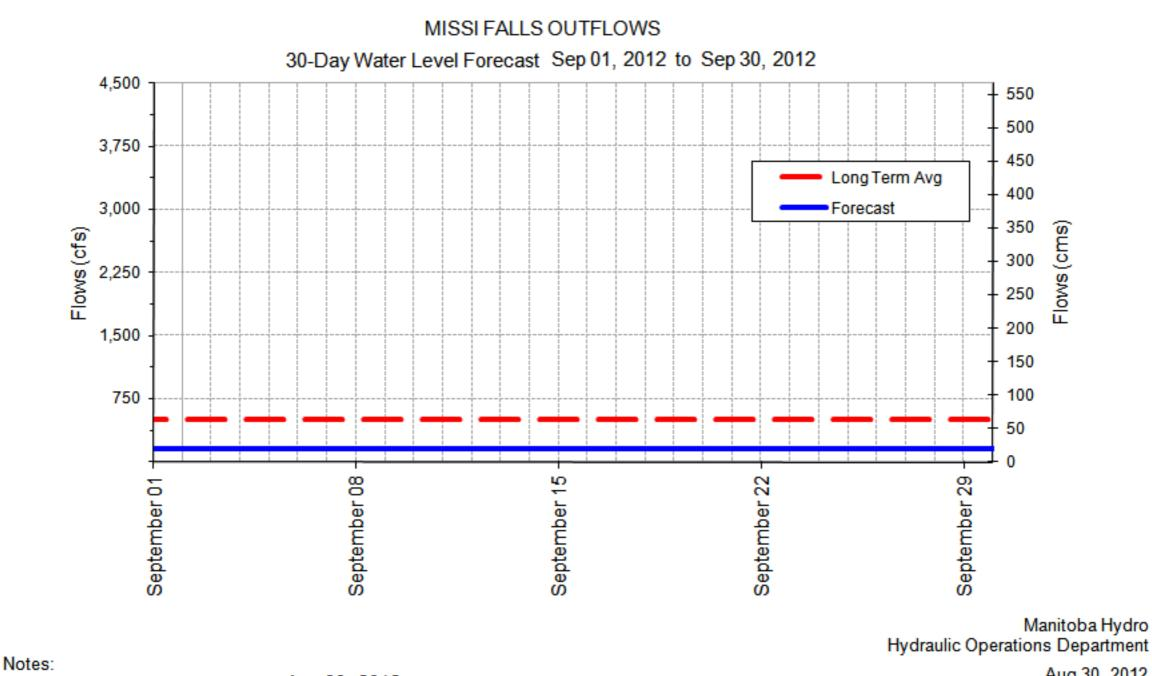


### NOTICE OF OPERATING PLAN FORECAST - **MISSI FALLS**

On September 1, 2012 the outflows from Missi Falls control structure are forecasted to be 730 cubic feet per second (cfs). The outflows are expected to remain failry constant near 730 cfs until the end of September.

This information is also available from the Manitoba Hydro website at www.hydro.mb.ca.

#### **Distribution List:** CHIEF, O-Pipon-Na-Piwin Cree Nation, South Indian Lake CHIEF, York Factory First Nation, York Landing CHIEF, Tataskweyak Cree Nation, Split Lake MAYOR, Town of Churchill Hudson Bay Port Company, Director Marine Ops, I. Sawatzky, Churchill Hudson Bay Port Company, Asst GM, S. Hutchins, Churchill South Indian Lake Trappers Association, C. Baker, South Indian Lake South Indian Lake Fishermens Association, S, Ducharme, South Indian Lake Town of Churchill, Chief Engineer Utilities, D. Kndiurin, Churchill Water Survey of Canada, K. Martinussen, Winnipeg York Landing Future Development, York Landing Arctic Radio CHTM Thompson for broadcast in Cree & English @ 7:00 PM & 8:30 PM for 4 consecutive days from receipt CBC North Country Radio for broadcast in Cree & English @ 8:30 AM & 12:30 PM for 4 consecutive days from receipt L&D Cable for broadcast twice daily as a Community Service Announcement CHYL York Landing Radio for broadcast in Cree & English twice daily for 4 consecutive days from receipt



- Based on EOP Forecast dated: Aug 30, 2012
- Period of Record: Apr/77 to Present
- Conversion: 1 cms = 35.31 cfs

Please post this graph in a conspicuous location for residents' reference.

Aug 30, 2012





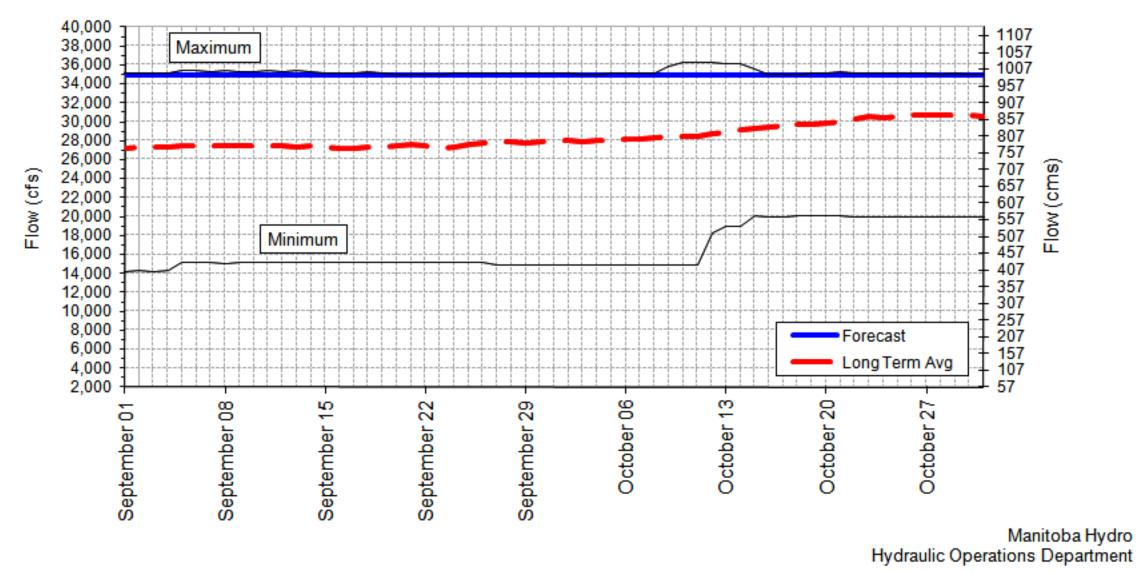
### NOTICE OF OPERATING PLAN FORECAST - **NOTIGI OUTFLOWS**

On September 1, 2012 the outflow from Notigi C.S. is forecasted to be 34,900 cubic feet per second (cfs). The outflow is expected to remain fairly constant near 34,900 cfs until the end of September.

During the month of October the outflow is expected to remain fairly constant near 34,900 cfs until the end of October.

Distribution List: CHIEF, Tataskweyak Cree Nation, Split Lake

### NOTIGI OUTFLOWS 60-Day Water Level Forecast Sep 01, 2012 to Oct 31, 2012



Notes:

- Based on EOP Forecast dated: Aug 30, 2012
- Period of Record: Apr/77 to Present
- Conversion: 1 cms = 35.31 cfs

A Manitoba Hydro

Aug 30, 2012



## NOTICE OF OPERATING PLAN FORECAST - **ODEI RIVER FLOW**

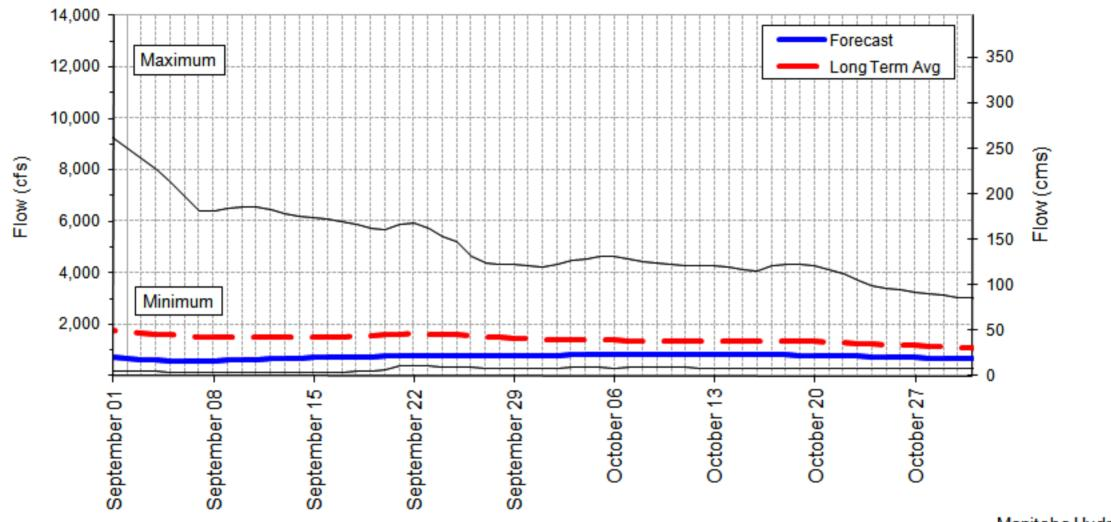
On September 1, 2012 the Odei River flow is forecasted to be 700 cubic feet per second (cfs). The flow is expected to gradually decrease to 600 cfs by the first week of the month and then gradually increase to 800 cfs by the end of September.

During the month of October the flow is expected to gradually decrease to 700 cfs by the end of the month.

Distribution List: CHIEF, Tataskweyak Cree Nation, Split Lake

### ODEI RIVER INFLOWS

60-Day Water Level Forecast Sep 01, 2012 to Oct 31, 2012



Notes:

Based on EOP Forecast dated: Aug 30, 2012

Period of Record: Apr/77 to Present

Conversion: 1 cms = 35.31 cfs

Manitoba Hydro Hydraulic Operations Department

Aug 30, 2012

▲ Manitoba Hydro



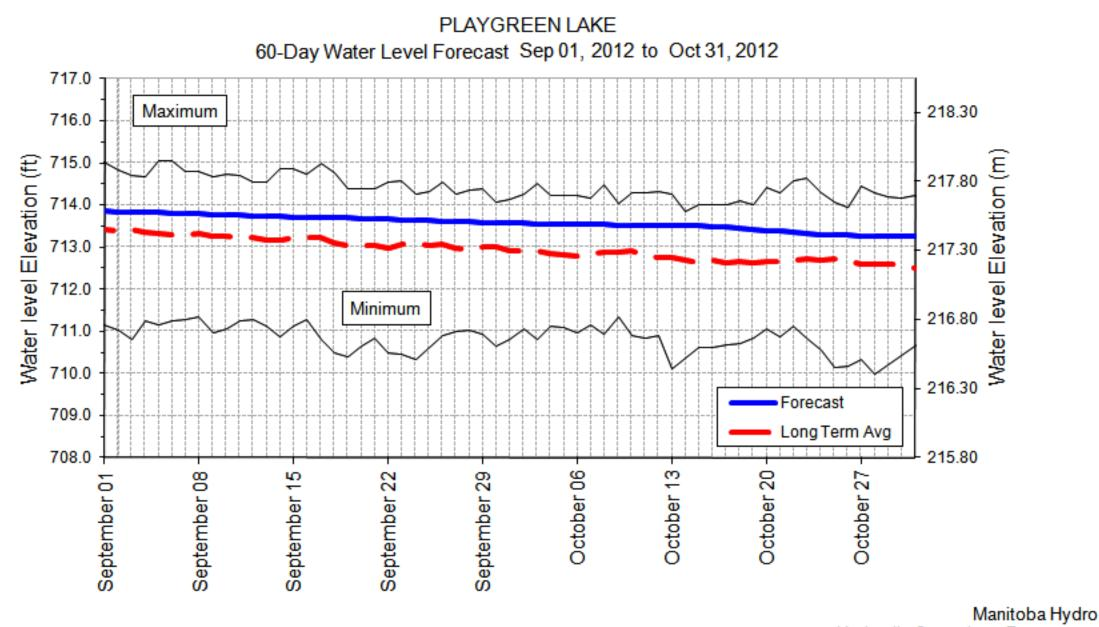
### NOTICE OF OPERATING PLAN FORECAST - **PLAYGREEN LAKE**

On September 1, 2012 the level of Playgreen Lake at Norway House is forecasted to be 713.9 feet. The level of the lake is expected to fall 3 inches to elevation 713.6 feet by the end of September.

During the month of October the level of the lake is expected to remain fairly constant until the third week of the month and then fall 4 inches to elevation 713.2 feet by the end of October.

This information is also available from the Manitoba Hydro website at www.hydro.mb.ca.

Distribution List: CHIEF, Norway House Cree Nation MAYOR, Norway House Community Council Dept of Highways & Trans, Marine Ops, W. Turenne, Winnipeg MB Water Stewardship, Environmental Assess & Review, B. Blunt, Winnipeg MB Conservation, Regional Wildlife Mgr, D. Hedman, Thompson Norway House Cree Nation, Mgr, W. Clark, Keenanow Trust CBC North Country Radio for broadcast as Community Service Announcement Arctic Radio CHTM Thompson for broadcast in Cree & English @ 7:00 PM & 8:30 PM for 4 consecutive days from receipt Norway House Radio for broadcast in Cree & English for @ 12:15 PM & 5:45 PM 4 consecutive days from receipt



Hydraulic Operations Department

Aug 30, 2012



Please post this graph in a conspicuous location for residents' reference.

Based on EOP Forecast dated: Aug 30, 2012

Period of Record: Apr/77 to Present
Conversion: 1 foot = 0.3048 metres

Notes:



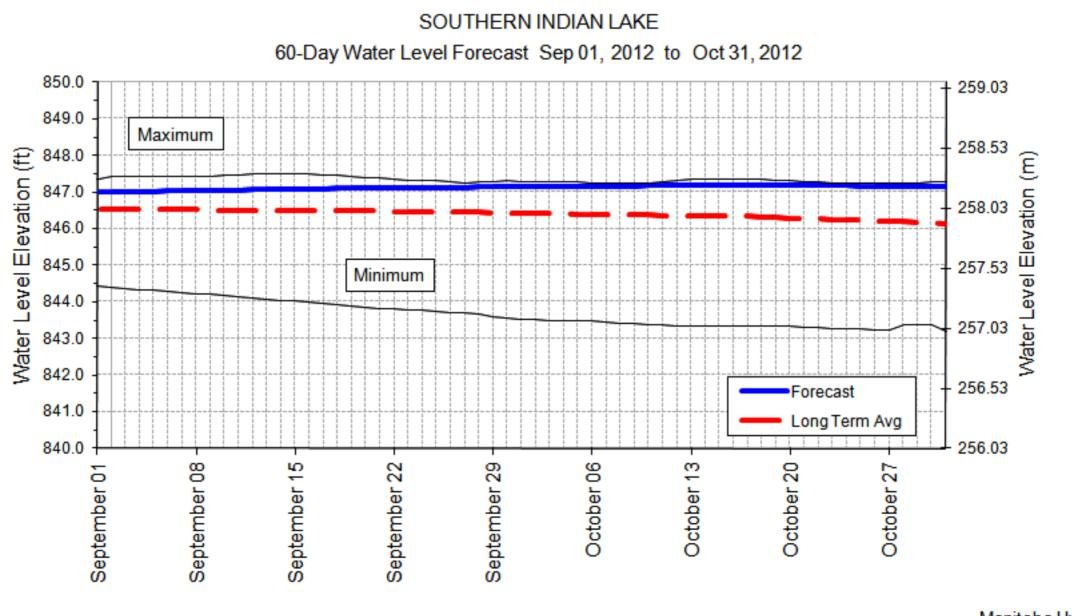
## NOTICE OF OPERATING PLAN FORECAST - **SOUTHERN INDIAN LAKE**

On September 1, 2012 the level of Southern Indian Lake is forecasted to be 847.0 feet. The level of the lake is expected to rise 2 inches to elevation 847.2 feet by the end of September.

During the month of October the level of the lake is expected to remain fairly constant near elevation 847.2 feet.

This information is also available from the Manitoba Hydro website at www.hydro.mb.ca.

Distribution List: CHIEF, O-Pipon-Na-Piwin Cree Nation, South Indian Lake CHIEF, Tataskweyak Cree Nation, Split Lake Dept of Highways & Trans, Marine Ops, W. Turenne, Winnipeg MB Conservation, Regional Wildlife Manager, D. Hedman, Thompson MB Conservation, Trapline Officer, L. Saskowski, Leaf Rapids South Indian Lake Trappers Association, C. Baker, South Indian Lake South Indian Lake Fishermens Association, S, Ducharme, South Indian Lake Arctic Radio CHTM Thompson for broadcast in Cree & English @ 7:00 PM & 8:30 PM for 4 consecutive days from receipt



Notes:

- Based on EOP Forecast dated: Aug 30, 2012
- Period of Record: Apr/77 to Present
- Conversion: 1 foot = 0.3048 metres

Please post this graph in a conspicuous location for residents' reference.

Manitoba Hydro Hydraulic Operations Department

Aug 30, 2012





## NOTICE OF OPERATING PLAN FORECAST - **SOUTHERN INDIAN LAKE INFLOWS**

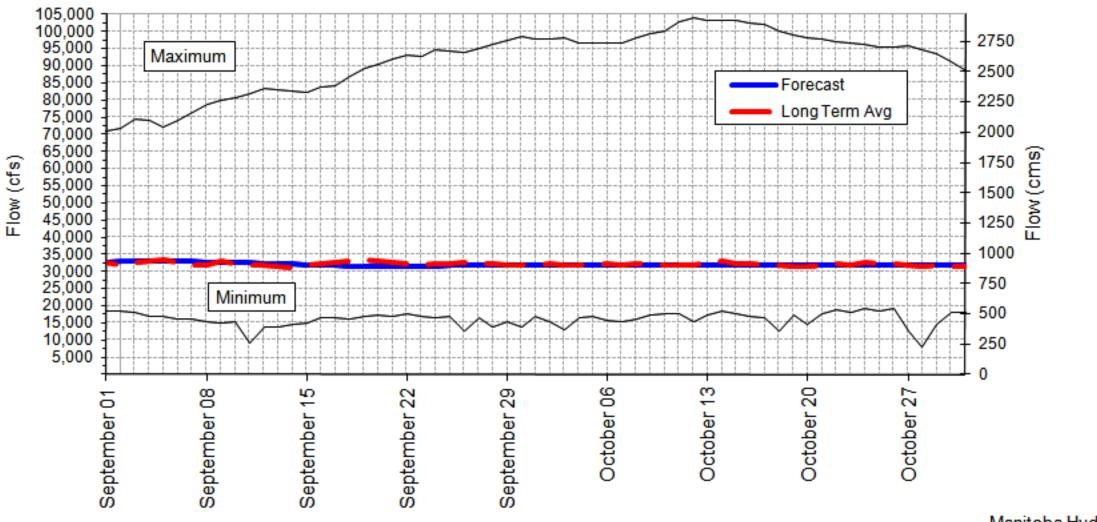
On September 1, 2012 the Southern Indian Lake inflow is forecasted to be 32,900 cubic feet per second (cfs). The lake inflow is expected to gradually decrease to 31,900 cfs by the end of the month.

During the month of October the inflow is expected to remain fairly constant near 31,800 cfs until the end of October.

Distribution List: CHIEF, Tataskweyak Cree Nation, Split Lake

# SOUTHERN INDIAN LAKE INFLOWS

60-Day Water Level Forecast Sep 01, 2012 to Oct 31, 2012



Manitoba Hydro Hydraulic Operations Department

Aug 30, 2012



Notes:

- Based on EOP Forecast dated: Aug 30, 2012
- Period of Record: Apr/77 to Present
- Conversion: 1 cms = 35.31 cfs



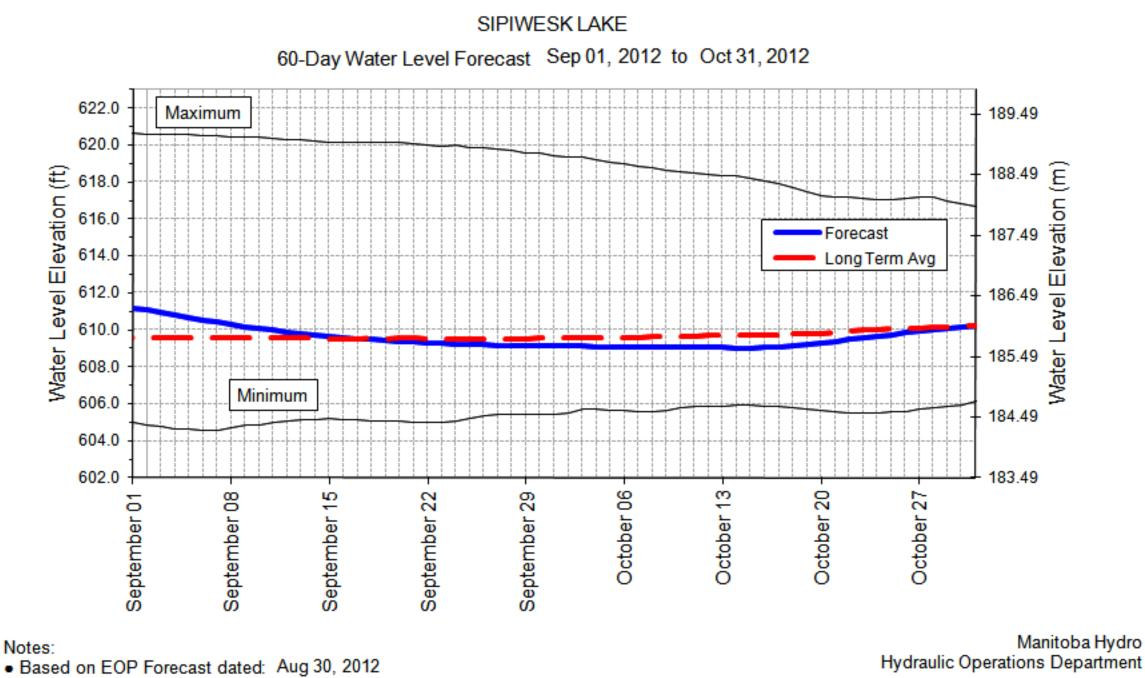
### NOTICE OF OPERATING PLAN FORECAST - **SIPIWESK LAKE**

On September 1, 2012 the level of Sipiwesk Lake is forecasted to be 611.2 feet. The level of the lake is expected to fall 2 feet 1 inch to elevation 609.1 feet by the end of September.

During the month of October the level of the lake is expected to fall 1 inch to elevation 609.0 feet by the second week of the month and then rise 1 foot 2 inches to elevation 610.2 feet by the end of the month.

This information is also available from the Manitoba Hydro website at www.hydro.mb.ca.

Distribution List: CHIEF, Cross Lake First Nation MAYOR, Cross Lake Community Council Cross Lake Communicator, M. Scott, Cross Lake MB Water Stewardship, Environmental Assess & Review, B. Blunt, Winnipeg MB Conservation, Cross Lake Tataskweyak Trust, Key Communicator, J. Garson, Split Lake CBC North Country Radio for broadcast as Community Service Announcement Arctic Radio CHTM Thompson for broadcast in Cree & English @ 7:00 PM & 8:30 PM for 4 consecutive days from receipt CFNC Cross Lake Radio for broadcast in Cree & English @ 12:30 PM & 6:30 PM for 4 consecutive days from receipt



- Period of Record: Apr/77 to Present
- Conversion: 1 foot = 0.3048 metres

Please post this graph in a conspicuous location for residents' reference.

Aug 30, 2012





## NOTICE OF OPERATING PLAN FORECAST - **SOUTH MOOSE LAKE**

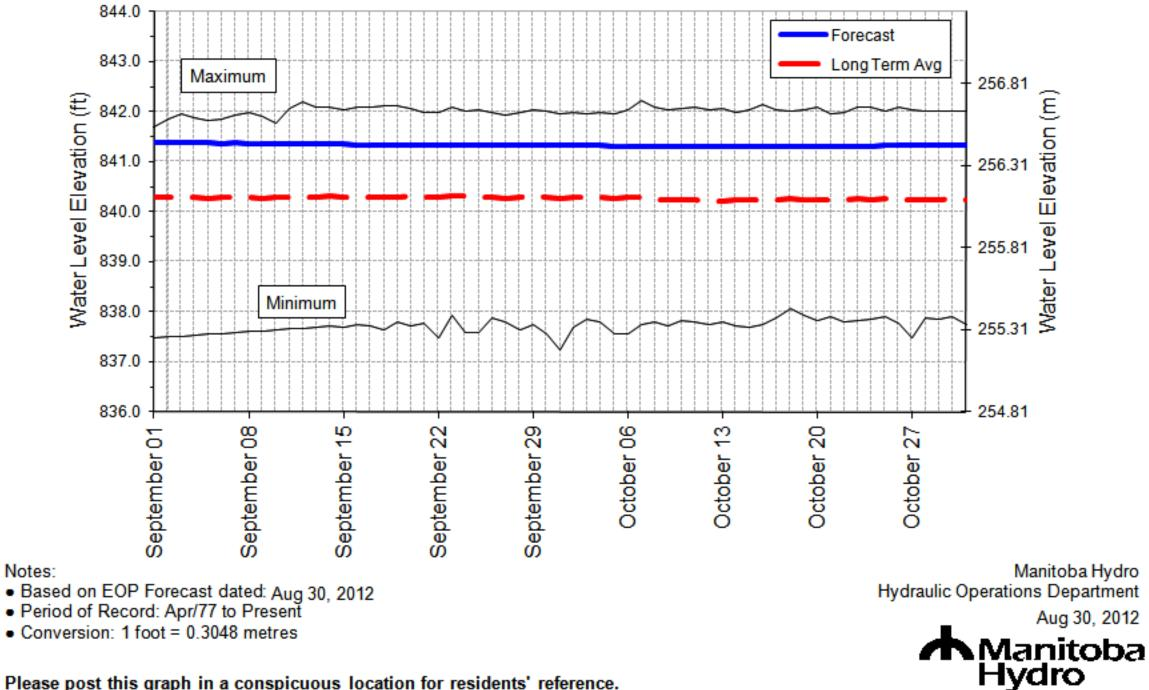
On September 1, 2012 the level of South Moose Lake is forecasted to be 841.4 feet. The level of the lake is expected to fall 1 inch to elevation 841.3 feet by the third week of the month and then remain fairly constant near elevation 841.3 feet until the end of September.

During the month of October the level of the lake is expected to remain fairly constant near elevation 841.3 feet.

This information is also available from the Manitoba Hydro website at www.hydro.mb.ca.

Distribution List: CHIEF, Mosakahiken Cree Nation, South Moose Lake MAYOR, Moose Lake Community Council Mosakahiken Cree Nation, Councilor, M. Anderton, Moose Lake Tolko Industries Ltd., T. Romanchuk, The Pas CBC North Country Radio for broadcast as Community Service Announcement Arctic Radio CJAR The Pas for broadcast in Cree & English @ 6:00 PM for 4 consecutive days from receipt (via CHTM for translation)

SOUTH MOOSE LAKE 60-Day Water level Forecast Aug 30, 2012 to Oct 31, 2012



Please post this graph in a conspicuous location for residents' reference.



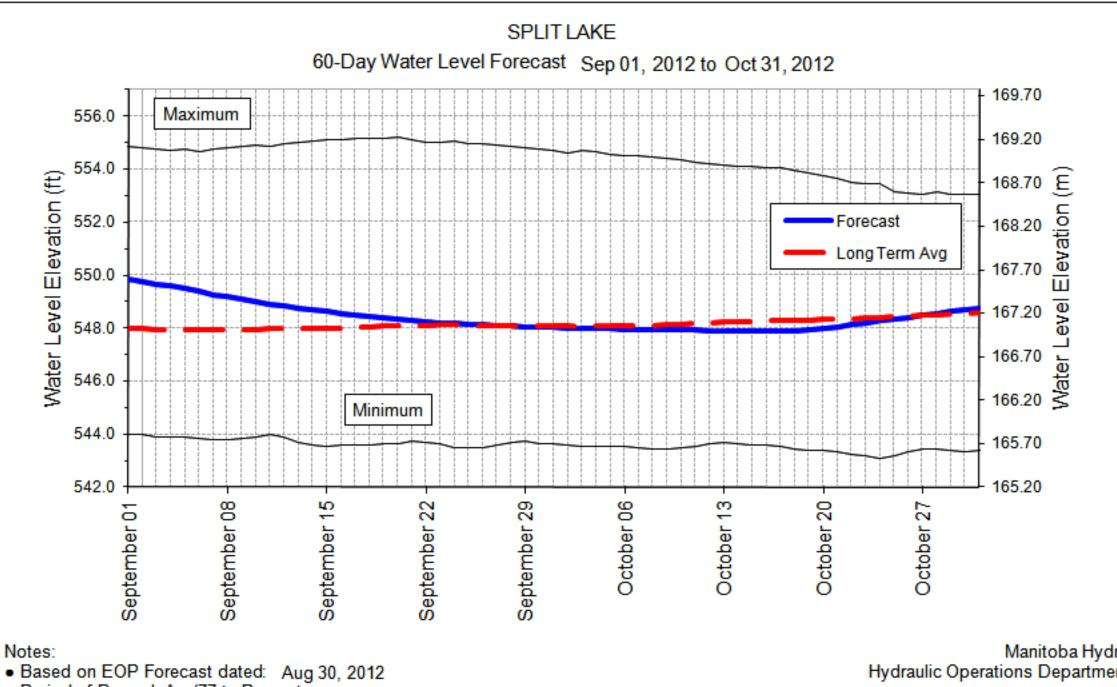
### NOTICE OF OPERATING PLAN FORECAST - **SPLIT LAKE**

On September 1, 2012 the level of Split Lake is forecasted to be 549.8 feet. The level of the lake is expected to fall 1 foot 9 inches to elevation 548.0 feet by the end of September.

During the month of October the level of the lake is expected to fall 2 inches to elevation 547.9 feet by the second week of the month and then rise 10 inches to elevation 548.7 feet by the end of the month.

This information is also available from the Manitoba Hydro website at www.hydro.mb.ca.

**Distribution List:** CHIEF, Tataskweyak Cree Nation, Split Lake CHIEF, York Factory First Nation, York Landing Dept of Highways & Trans, Marine Ops, W. Turenne, Winnipeg Hobbs & Assoc, B. Kennedy, Winnipeg Hobbs & Assoc, A. Skok, Winnipeg Illford Community Council, Illford MB Conservation, Regional Wildlife Mgr, D. Hedman, Thompson MB Conservation, Trapline Officer & Comm Fish Mgr, C. Pronteau, Split Lake MB Water Stewardship, Environmental Assess & Review, B. Blunt, Winnipeg Tataskweyak Trust, Key Communicator, J. Garson, Split Lake Tataskweyak Trust, Mgr, M. Garson, Split Lake Tataskweyak Environmental Monitoring Agency, Mgr, V. Spence, Split Lake Tataskweyak Cree Nation, V. Flett, Split Lake York Landing Future Development, York Landing CBC North Country Radio for broadcast as Community Service Announcement Arctic Radio CHTM Thompson for broadcast in Cree & English @ 7:00 PM & 8:30 PM for 4 consecutive days from receipt CJKD Split Lake Radio for broadcast in Cree & English twice daily for 4 consecutive days from receipt CHYL York Landing Radio for broadcast in Cree & English twice daily for 4 consecutive days from receipt



- Period of Record: Apr/77 to Present
- Conversion: 1 foot = 0.3048 metres

Manitoba Hydro Hydraulic Operations Department

Aug 30, 2012



Please post this graph in a conspicuous location for residents' reference.



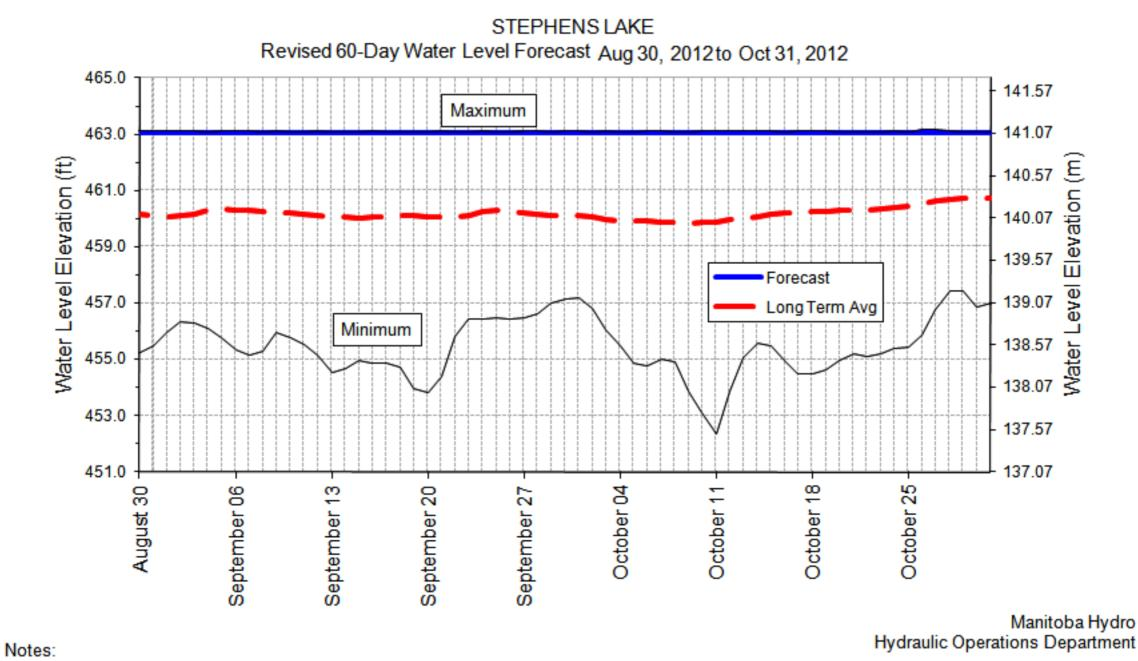
### NOTICE OF OPERATING PLAN FORECAST - **STEPHENS LAKE**

On September 1, 2012 the level of Stephens Lake is forecasted to be 462.9 feet. The level of the lake is expected to remain fairly constant near elevation 462.9 feet during the month of September.

During the month of October the level of the lake is expected to remain fairly constant near elevation 462.9 feet.

This information is also available from the Manitoba Hydro website at www.hydro.mb.ca.

Distribution List: CHIEF, Tataskweyak Cree Nation, Split Lake CHIEF, York Factory First Nation, York Landing CHIEF, Fox Lake First Nation, Gillam Illford Community Council, Illford MB Conservation, Regional Wildlife Mgr, D. Hedman, Thompson MB Water Stewardship, Environmental Assess & Review, B. Blunt, Winnipeg Tataskweyak Trust, Key Communicator, J. Garson, Split Lake Tataskweyak Trust, Mgr, M. Garson, Split Lake York Landing Future Development, York Landing CBC North Country Radio for broadcast as Community Service Announcement Arctic Radio CHTM Thompson for broadcast in Cree & English @ 7:00 PM & 8:30 PM for 4 consecutive days from receipt CJKD Split Lake Radio for broadcast in Cree & English twice daily for 4 consecutive days from receipt



- Based on EOP Forecast dated: Aug 30, 2012
  - Period of Record: Apr/77 to Present
  - Conversion: 1 foot = 0.3048 metres

Please post this graph in a conspicuous location for residents' reference.

Aug 31, 2012





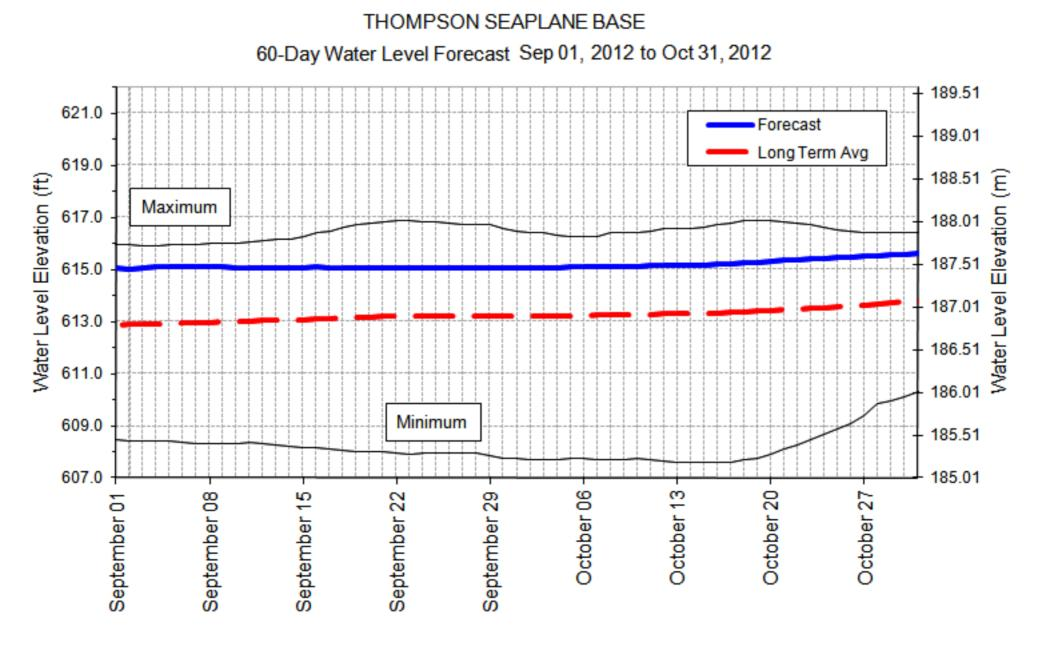
## NOTICE OF OPERATING PLAN FORECAST - **THOMPSON SEAPLANE BASE**

On September 1, 2012 the level of Thompson Seaplane Base is forecasted to be 615.1 feet. The level of the river is expected to rise 1 inch to elevation 615.1 feet by the first week of the month and then remain fairly constant near elevation 615.1 feet until the end of September.

During the month of October the level of the river is expected to rise 7 inches to elevation 615.6 feet by the end of the month.

This information is also available from the Manitoba Hydro website at www.hydro.mb.ca.

**Distribution List:** MAYOR, City of Thompson Seaplane Base Office, Thompson Thompson Seaplane Owners, Thompson



### Notes:

- Based on EOP Forecast dated: Aug 30, 2012
- Period of Record: Apr/77 to Present
- Conversion: 1 foot = 0.3048 metres

Please post this graph in a conspicuous location for residents' reference.

Manitoba Hydro Hydraulic Operations Department Aug 30, 2012

